Pêches et Océans Canada

Licence Number: XFSC 363 2019

File Number: LFA-19-CL242 Lower Fraser Non-Signatories

Valid From: 07-Nov-2019 Expiry Date: 18-Nov-2019

This licence is issued under the authority of SECTION 4 OF THE ABORIGINAL COMMUNAL FISHING LICENCES REGULATIONS.

This licence is not intended to define an Aboriginal right to fish or its scope; however, for the fishing season, it is intended to provide a mechanism, for reasons of proper management and control of the fisheries and conservation and protection of fish, for requiring compliance with the provisions of this licence.

This licence is subject to the *Fisheries Act* and regulations thereunder, and confers the authority to fish under the following conditions: Food, Social, and Ceremonial purposes.

Licence/Permit Activity Description:

ABORIGINAL COMMUNAL FISHING LICENCE FOR LOWER FRASER RIVER FIRST NATIONS FOR SALMON

This licence is issued to the Chawathil, Katzie, Kwantlen, Leqamel, Matsqui, Popkum, and Yakweakwioose First Nations for and on behalf of the members of those First Nations and subject to the Fisheries Act and Regulations thereunder, confers the authority to fish for the following purpose: Food, Social and Ceremonial.

Period of Activity:

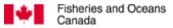
Subject to ammendments to the conditions of this licence and subject to close times as may be varied by the Director-General, Pacific Region, DFO in accordance with the Fishery (General) Regulations, species of fish set out in this licence may be harvested under this licence. Subject to closures and other terms and conditions of this licence, the authority to fish under this licence will expire on November 18, 2019 or earlier if DFO, after consultation with the First Nation has determined that the maximum quantity has been reached.

Licence Holders:	
FIN: 108213	CHAWATHIL INDIAN BAND
FIN: 108217	KATZIE INDIAN BAND
FIN: 108218	KWANTLEN FIRST NATION
FIN: 127541	LEQ' A: MEL FIRST NATION
FIN: 108222	MATSQUI INDIAN BAND
FIN: 108224	POPKUM INDIAN BAND
FIN: 108237	YAKWEAKWIOOSE INDIAN BAND

Species, Quantity of Fish, Area(s) and Gear:

Licence Holder: All

Species: CHUM SALMON (Oncorhynchus keta)



Pêches et Océans

Canada

Licence Number: XFSC 363 2019

File Number: LFA-19-CL242 Lower Fraser Non-Signatories

Valid From: 07-Nov-2019 18-Nov-2019 Expiry Date:

Allowable Fishing

Times:

Start Date: Friday, November 8, 2019 End Date: Monday, November 11, 2019

Times: 09:00 - 17:00 daily

Drift Net - Subarea 3 and Subarea 4 for Katzie and Kwantlen First Details:

Nations only.

Friday, November 8, 2019 Start Date: End Date: Monday, November 11, 2019

Times: 08:00 - 16:00 daily

Details: Drift Net - Subarea 4 to Subarea 11 for all Communities identified in the

licence except Katzie and Kwantlen First Nations.

Start Date: Friday, November 15, 2019 End Date: Monday, November 18, 2019

Times: 08:00 - 16:00 daily

Drift Net Details:

Gear: Gillnet, Drift

Licence Area: PORT MANN BRIDGE TO MISSION; MISSION BRIDGE TO HARRISON RIVER;

HARRISON TO HOPE

Additional Descriptions: Gear and Gear Identification: The following gear is permitted:

During each opening in the Fishery, each Participant may fish using either one Drift Net or one Set Net, but not both.

Drift Nets on condition that:

- i. Nets do not exceed a maximum of 50 fathoms or 300 feet in length and a maximum depth of 60 meshes with a minimum mesh size of 6-1/4";
- ii. Each Participant fishes only one net;
- iii. Only one net is fished from any vessel;
- iv. Each net is attended at all times by the Participant who is fishing the net;
- v. No vessel fishing under the authority of this licence may have on board, in a hung condition (on the drum), any drift net with a mesh size less than 6-1/4" inches, or in excess of 50 fathoms that does not meet the conditions in (i) above;
- vi. Spare nets on board a vessel actively fishing are kept in a stowed condition.

Licence Holder: ΑII

Species: CHUM SALMON (Oncorhynchus keta)

Allowable Fishing

Times:

Start: Thursday, November 7, 2019 at 17:00 End: Monday, November 11, 2019 at 17:00

Details: Set net

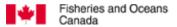
> Start: Thursday, November 14, 2019 at 17:00 Monday, November 18, 2019 at 17:00 End:

Details: Set net

Gear: Gillnet, Set, Anchored

Licence Area: PORT MANN BRIDGE TO MISSION; MISSION BRIDGE TO HARRISON RIVER;

HARRISON TO HOPE



Pêches et Océans Canada

Licence Number: XFSC 363 2019

File Number: LFA-19-CL242 Lower Fraser Non-Signatories

Valid From: 07-Nov-2019 Expiry Date: 18-Nov-2019

Additional Descriptions: Set Nets on condition that;

i. Nets do not exceed a maximum of 16.60 fathoms or 100 feet and a maximum depth of 60 meshes with a minimum mesh size of 6-1/4";

ii. All Set Nets are identified by a floating buoy prominently displaying the Participant's designation number, and the Participant's designation number is the only number displayed on the buoy;

iii. All Set Nets fished from poles have buoys attached to the end of the net farthest from the beach by means of a tag line of sufficient length to allow the buoys to be on the surface of the water and clearly visible for inspection at all times;

Additional Information:

AREA: Drift net and set net fishing is permitted in the following area(s):

Subarea 3 - Port Mann Bridge to Kanaka Creek

Those waters of the Fraser River downstream of a line projected from a red boundary sign located at Kanaka Creek (north side of Fraser River), to a red boundary sign at the upstream end of Derby Reach (south side of Fraser River), to the Port Mann Bridge.

Subarea 4 - Kanaka Creek to Mission Bridge

Those waters of the Fraser River downstream of the Canadian Pacific Railway Bridge at Mission and bounded on the west by a line projected from a red boundary sign located at Kanaka Creek (north side of Fraser River), to a red boundary sign at the upstream end of Derby Reach (south side of Fraser River).

Subarea 5 - Mission Bridge to Sumas River mouth

Those waters of the Fraser River bounded on the west by the downstream side of the Canadian Pacific Railway Bridge at Mission and on the east by a line from a white boundary sign on the upstream side of the Fraser River at the mouth of the Sumas River, thence true north to a white boundary sign on the opposite shore.

Subarea 6 - Sumas River to Harrison

Those waters of the Fraser River bounded on the west by a line from a white boundary sign on the upstream side of the Fraser River at the mouth of the Sumas River, thence true north to a white boundary sign on the opposite shore and bounded on the east by a line from a white boundary sign on the upstream side of the Fraser River at the mouth of the Harrison River, thence true south to a white boundary sign on the southern shore of the Fraser River and those waters of the Harrison River downstream of the Highway Number 7 Bridge.

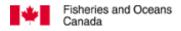
Subarea 7 - Harrison to Laidlaw

Those waters of the Fraser River bounded on the west by a line from a white boundary sign on the upstream side of the Fraser River at the mouth of the Harrison River, thence true south to a white boundary sign on the southern shore of the Fraser River and bounded on the east by a line from the mouth of Jones Creek on the south bank of the Fraser River, thence northwest to the north bank of the Fraser River.

Subarea 8 - Laidlaw to Hope Bridge

Those waters of the Fraser River bounded on the west by a line from the mouth of Jones Creek on the south bank of the Fraser River, thence northwest to the north bank of the Fraser River, and on the east by the downstream side of the bridge across the Fraser River at Hope.

Terms and Conditions:



Pêches et Océans Canada

Licence Number: XFSC 363 2019

File Number: LFA-19-CL242 Lower Fraser Non-Signatories

Valid From: 07-Nov-2019 Expiry Date: 18-Nov-2019

Definitions

'DFO' means Fisheries and Oceans Canada;

'Drift Net' means a gillnet free floating in the water, not attached in any manner to the shore, operated from a boat;

'First Nation' means the First Nations;

'First Nations' means the Chawathil, Katzie, Kwantlen, Leq'amel, Matsqui, Popkum, and Yakweakwioose First Nations:

'Fishery' means fishing under the authority of this licence:

'FVAFS' means the means the Fraser Valley Aboriginal Fisheries Society that will deliver the area catch monitoring program for FSC fisheries, except those fisheries conducted by the Sts'ailes and Yale First Nations;

'Hatchery Marked coho salmon' means any coho salmon with a healed scar in place of the adipose fin;

'Participant' means an individual designated in accordance with this licence to fish under the authority of this licence;

'Set Net' means a gillnet that is either tied to shore at one end and anchored in the river at the other end, or anchored in the river at both ends, or tied to the shore at one end and tied to a net pole at the other end.

Species

The Fishery is limited to the harvest of chum salmon with an incidental harvest of chinook salmon, pink salmon and hatchery-marked coho salmon.

All efforts and attempts shall be made to return all non-target species including sockeye, wild coho salmon, steelhead salmon and sturgeon, to the water alive and unharmed. After all efforts and attempts to return all non-target species to the water alive and unharmed have been made, wild coho salmon may be retained. Sockeye salmon, steelhead and sturgeon must not be retained.

Use of Fish

Fish caught under this licence are for food, social and ceremonial purposes. Without prejudice to future agreements or regulations, sale of fish caught under this licence is not permitted.


Designation of Participants

Participants must have proof of First Nation membership or a designation card to fish under the authority of this licence. Proof of First Nation membership shall be a First Nation status card or a letter of authorization issued by one of the First Nations. A designation card may be obtained from one of the First Nations, and will be issued to a Participant at the time of designation. A designation card will contain a likeness of the Participant, the Participant's date of birth and a designation number for the Participant. Designations are personal and non-transferable.

Participants designated to fish under this licence shall carry their proof of First Nation membership or designation card participating in the Fishery, including the harvesting, transporting and landing of fish, and will present such documentation on request by any fishery officer or fishery guardian.

Catch Monitoring and Harvest Reporting

All Participants must report the number and species of fish caught in the Fishery, as well as the number of fish retained, to Dale Joe at the FVAFS Telephone: 1- (604) 858-8589, Fax: 1- (604) 858-8572 immediately following the Fishery. The FVAFS will collect all catch statistics and report this information to Karen Burnett, Management Biologist, at the DFO office at Annacis Island Telephone: (604) 666-4819 Fax: (604) 666-7112 within 48 hours of the Fishery on the 'Catch Reporting Form' provided by DFO.



Canada

Licence Number: XFSC 363 2019

File Number: LFA-19-CL242 Lower Fraser Non-Signatories

Valid From: 07-Nov-2019 Expiry Date: 18-Nov-2019

Daily updates will be provided to DFO Resource Management staff. During the drift fishery, the observers will keep a daily running tally of the numbers of salmon harvested by species, a tally of the number and species of fish released and total soak time (start and finish) of each drift on the form provided by DFO Resource Management staff. This information will be provided to DFO Resource Management staff at fax: (604) 666-7112 and Dale Joe - FVAFS Department at fax 1- (604) 858-8572 within 48 hours of the close of the fishery.

Other Provisions

Pursuant to subsection 22(6) of the Fishery (General) Regulations, compliance with the Fisheries Act and the regulations made under the Act is a condition of this licence.

Replaced due to Issue Error

Licence Issued: 06 November 2019

Licence Printed: 06 November 2019

Licence Issued By: LOURDES WHYTE, Fisheries and Oceans Canada